

# From the European Ground Motion Service to the Displacement Gradients: A Tool to Assess the Potential Damage of buildings

Saeedeh Shahbazi, Anna Barra, Michele Crosetto, Jose Navarro, Maria Cuevas-Gonzales

Centre Tecnològic de Telecomunicacions de Catalunya (CTTC/CERCA), Barcelona, Spain.

FRINGE 2023 University of Leeds, UK | 11 - 15 September 2023

#### 💳 🖬 📲 💳 🔚 📲 📲 📲 📲 📲 📲 📲 📲 🔤 🛶 🖓 🚬 📲 米 ∓ 🛨 🔤 🚾 🐏 🔹 the European Space Agenc

#### List of content



1.Context and motivation

2.Objective

3.Methodology: from EGMS to Potential Damage Map

1.Active Deformation Areas (ADA) Approach: results in Granada (Spain)

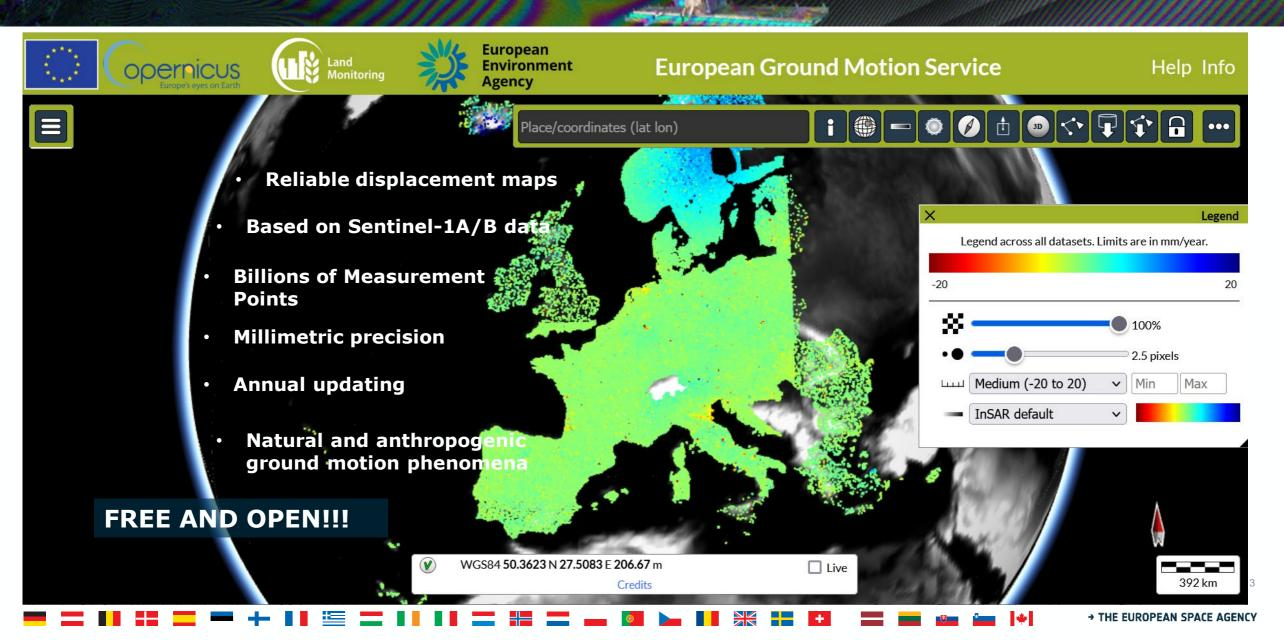
2.Building-wise Approach: results in Barcelona (Spain)

4.Remarks

**5.**Conclusions

#### **Context: The EGMS**

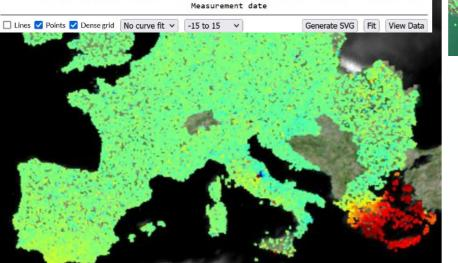


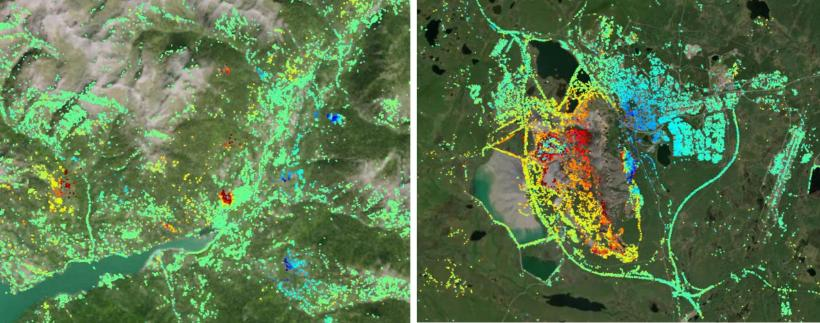


#### **Context: The EGMS**







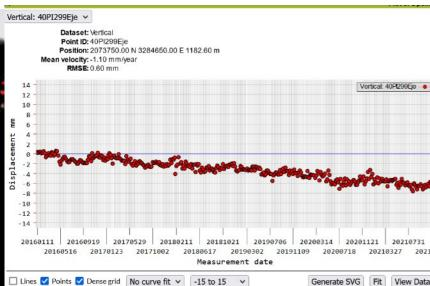


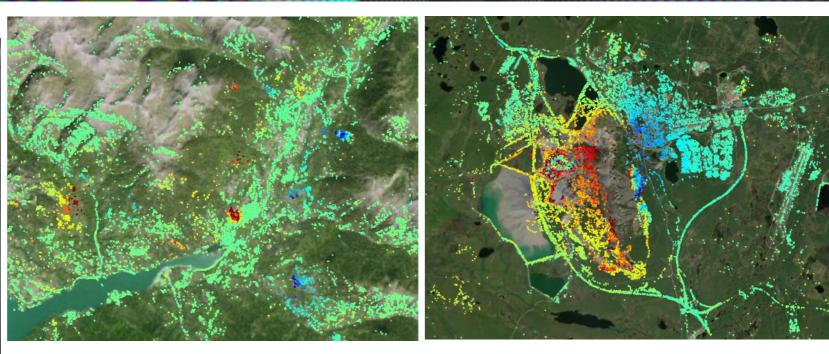
The analysis and interpretation is difficult and time-consuming, demanding a high level of expertise and a specific background

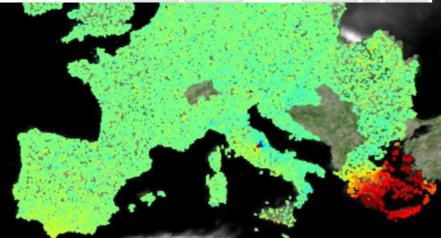


#### **Context: The EGMS**









Maximise the EGMS data exploitation and the uptake by non-InSAR expert: tools to **automatically** analyse them and to generate maps to **support hazard**, **exposure** and **risk assessment** 

R 🔺 S T 🌐 🖸 L







Improve the **operational use** of EGMS information through the generation of "**secondary products**"



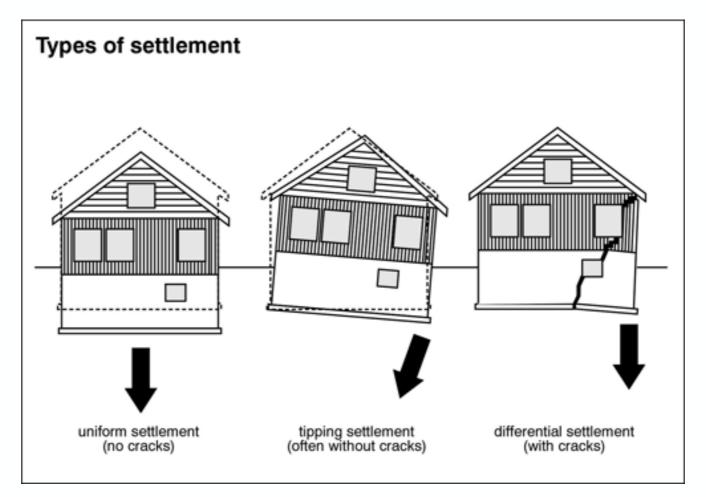
Tool to automatically identifying buildings and urban structures that may be at risk of damage



**Potential Damage Maps** 

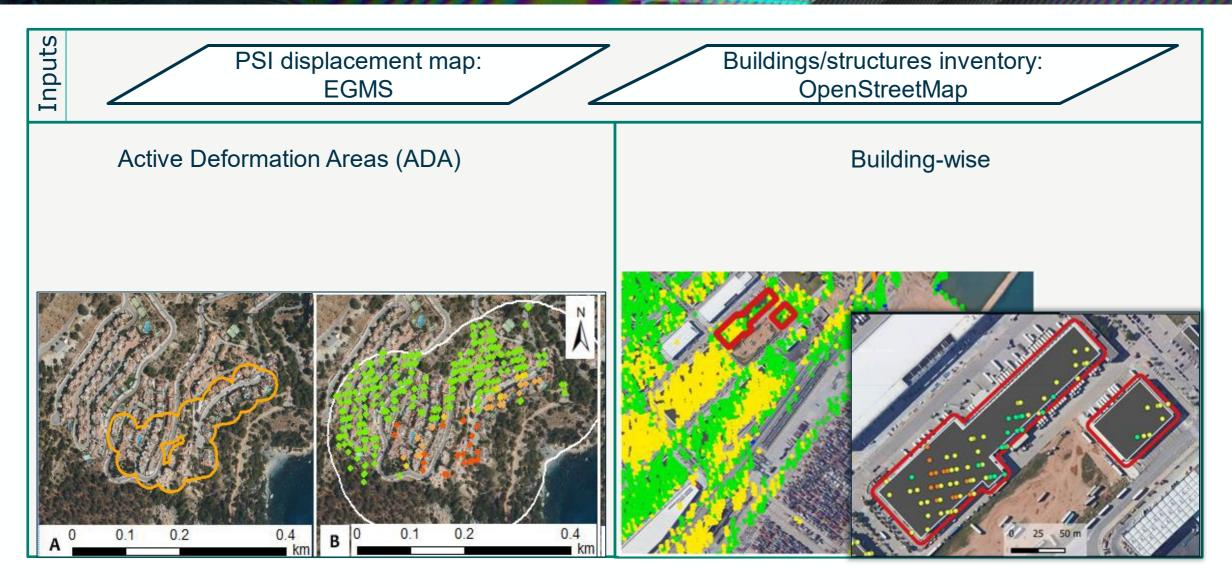


# MAIN INFORMATION: spatial gradients of displacements (differential settlement)



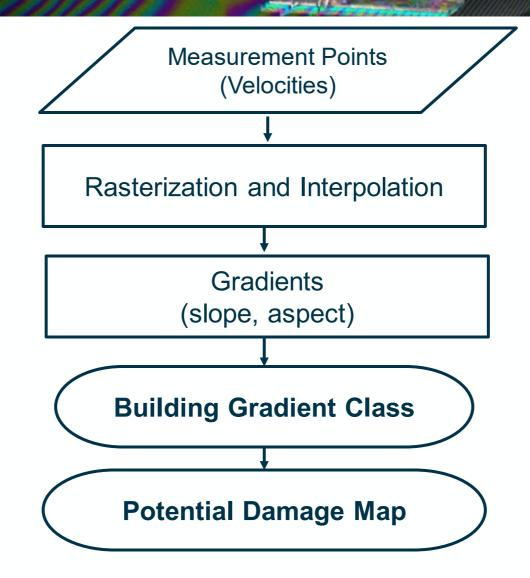
→ THE EUROPEAN SPACE AGENCY



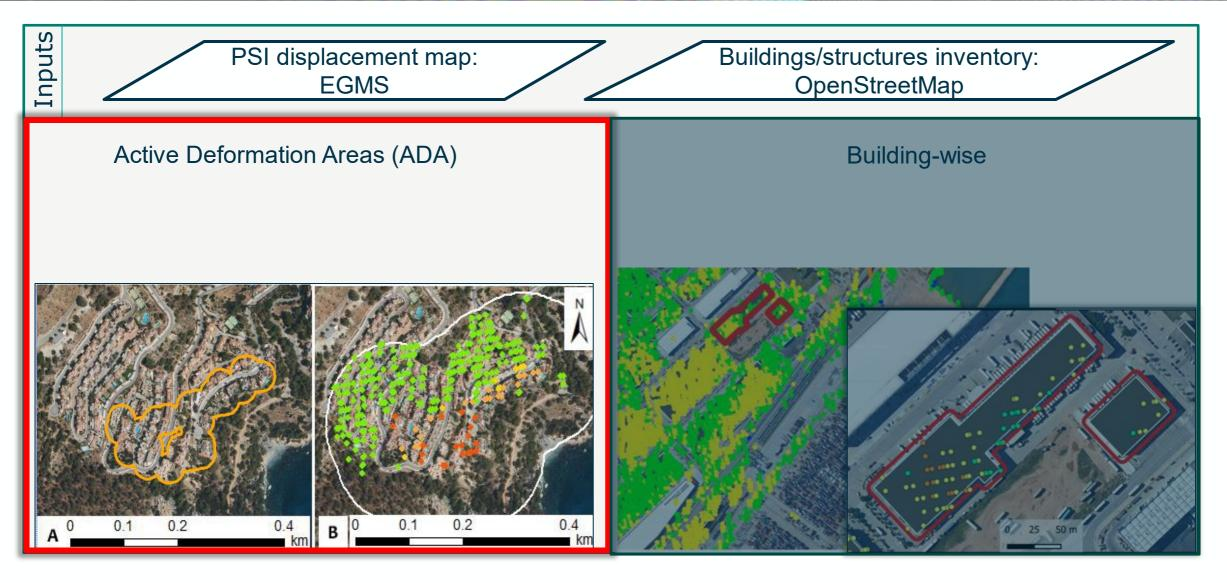




9

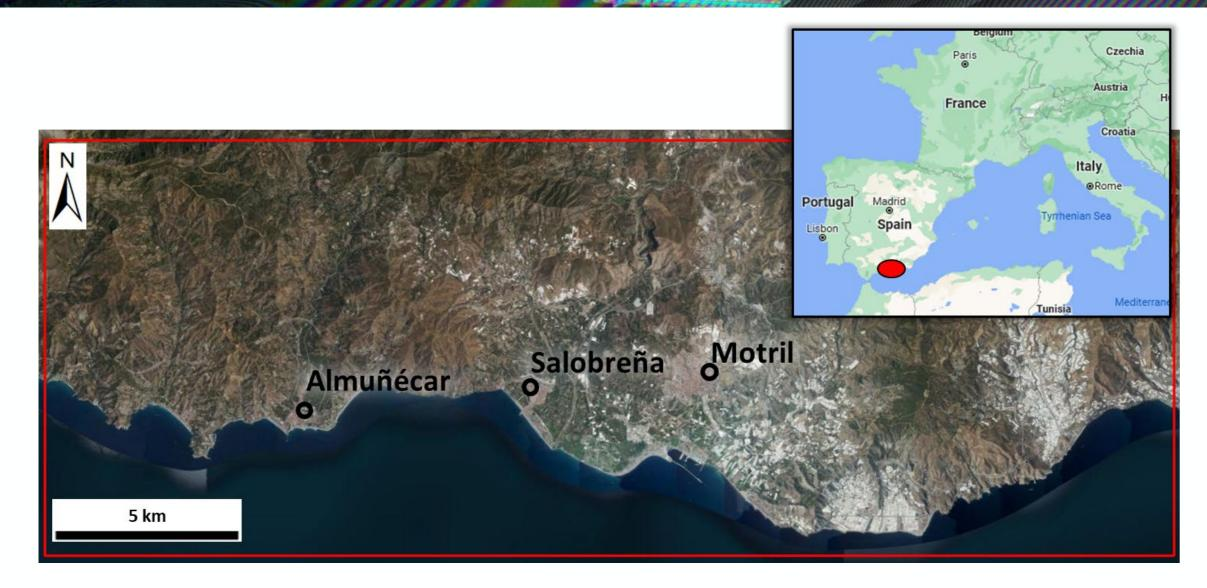






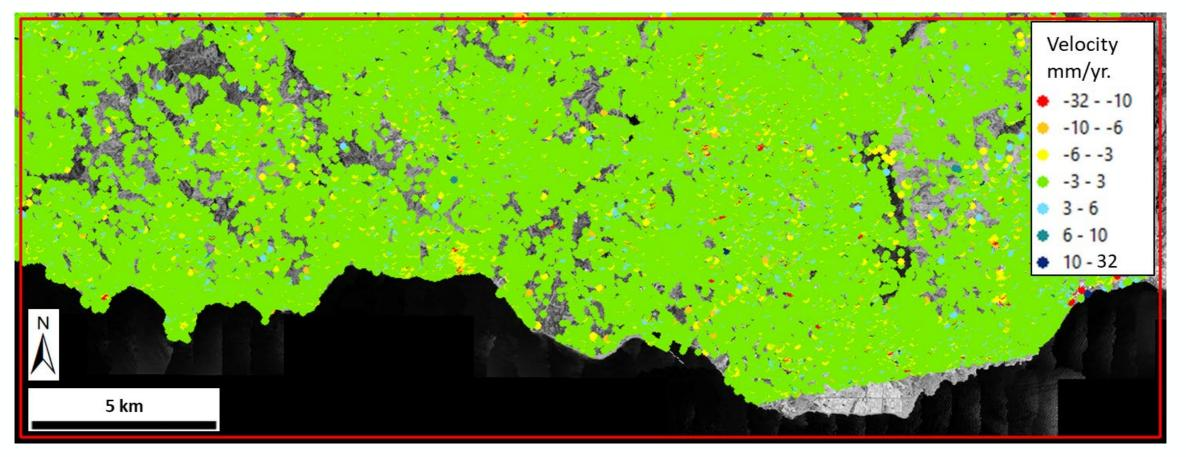
💳 🔜 📲 🚍 💳 🕂 📲 🔚 🔚 🔚 🔚 🔚 🔚 📥 🚳 🍉 📲 🚼 🖬 🖬 📾 💩 🏜 💓 🔸 THE EURO








PSI displacement map

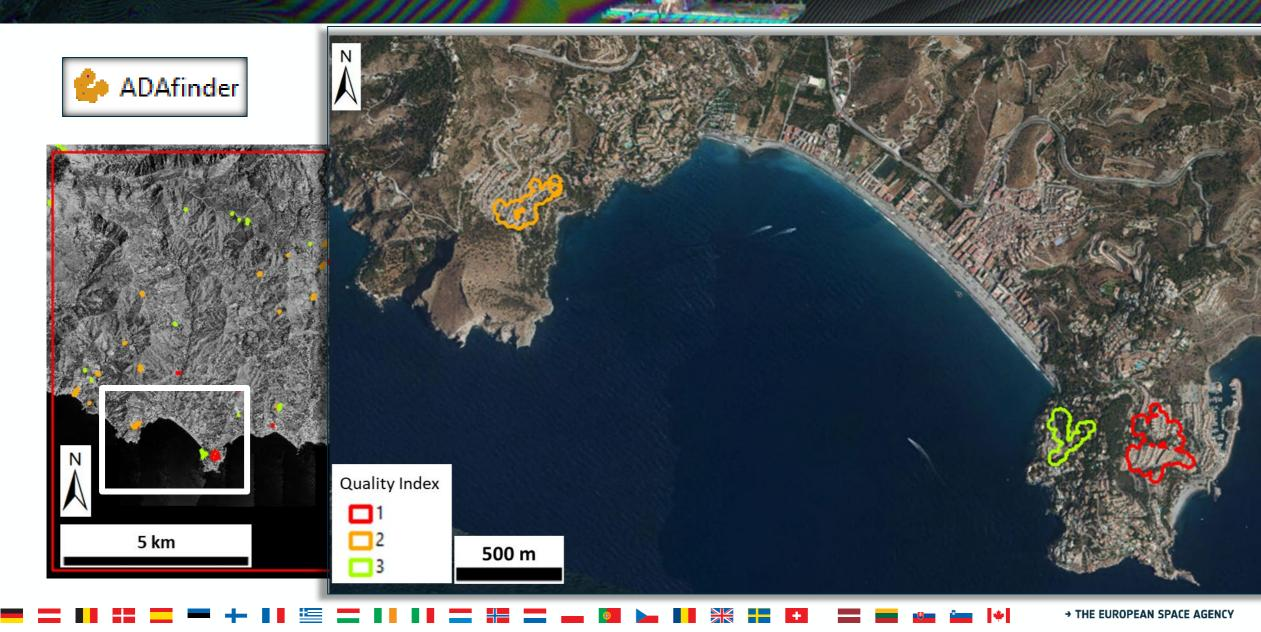




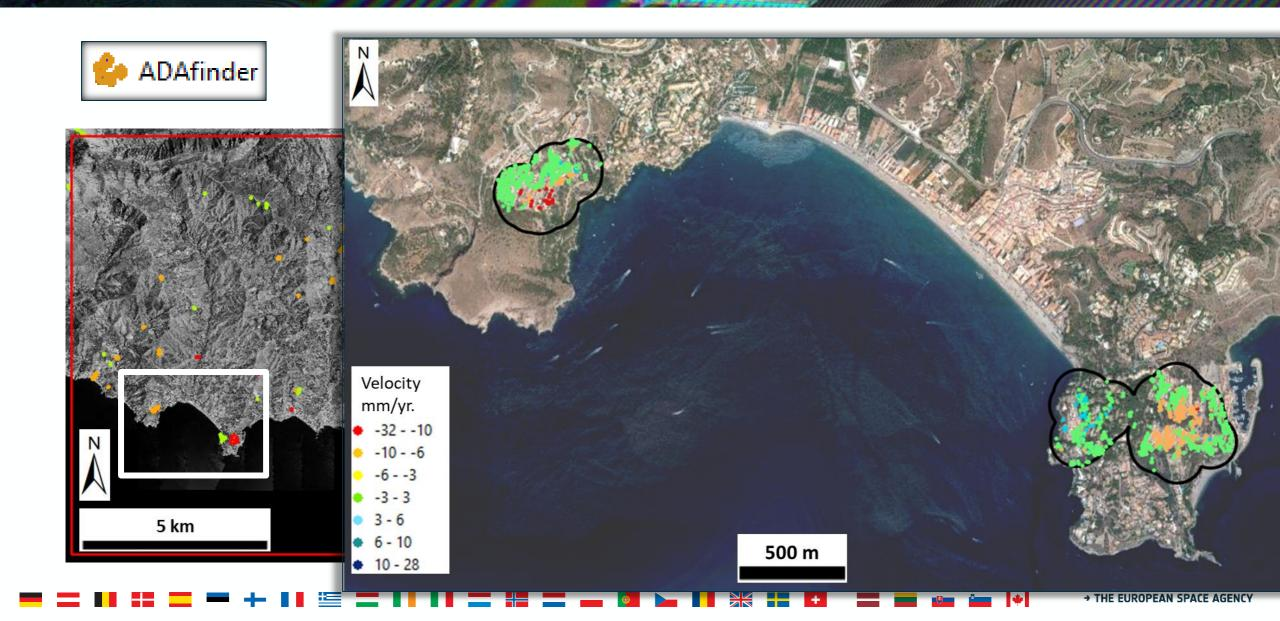


🕂 🔜 💿 🌬 📕 🗮 🕂 🔜 🚥 💷 👾 🛛 THE EUROPEAN SPACE AGENCY

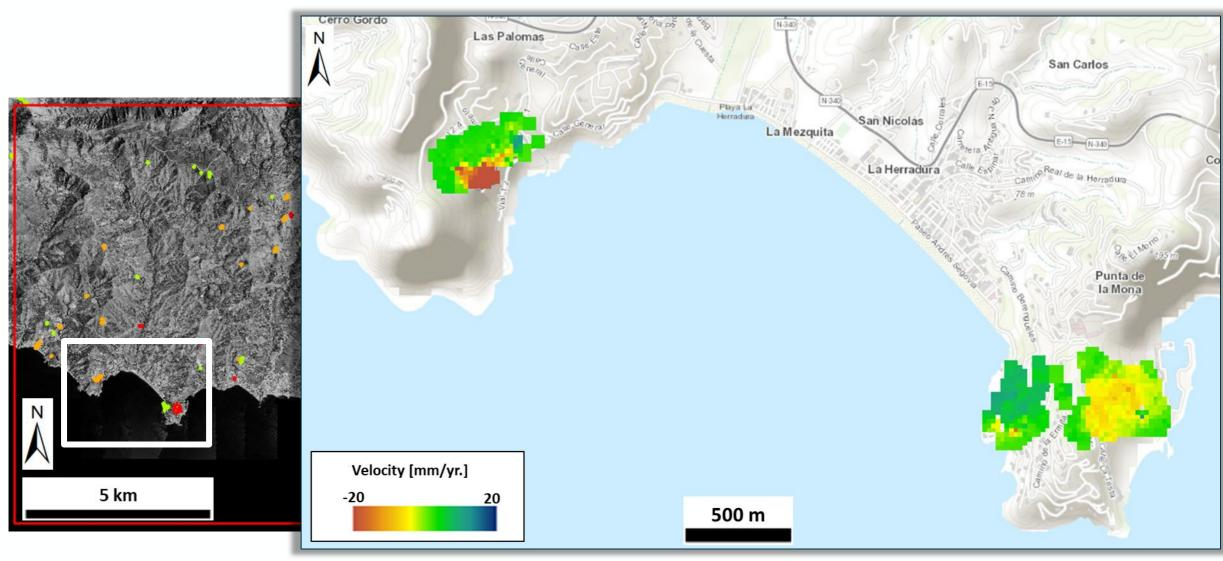








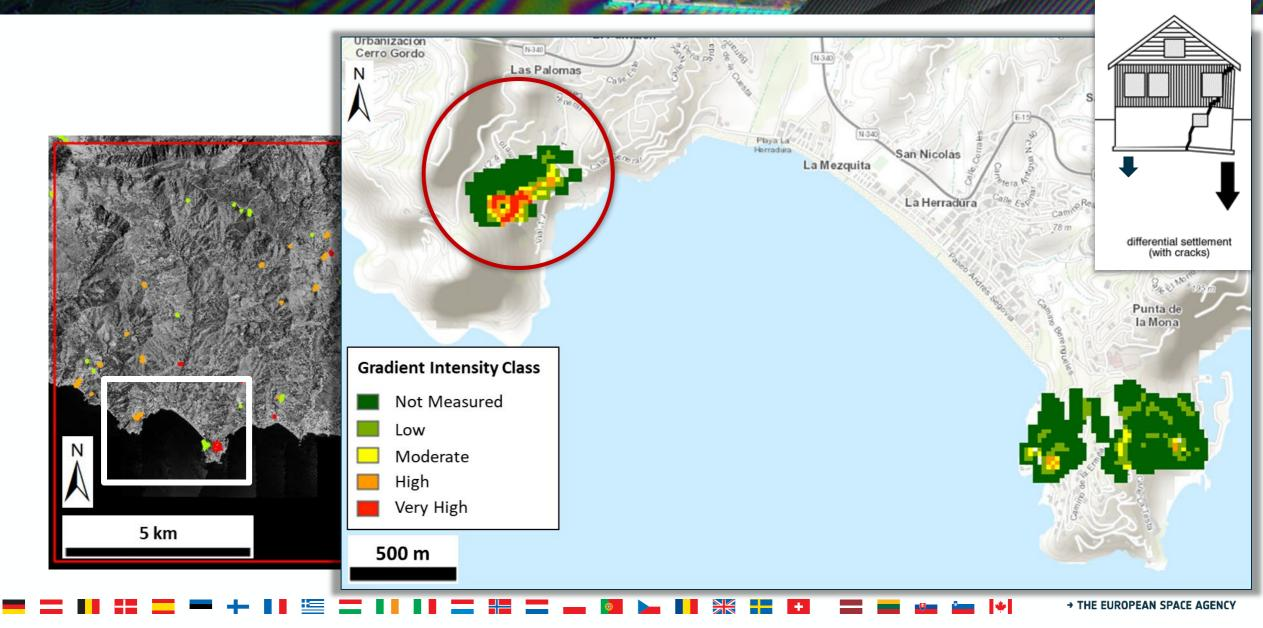


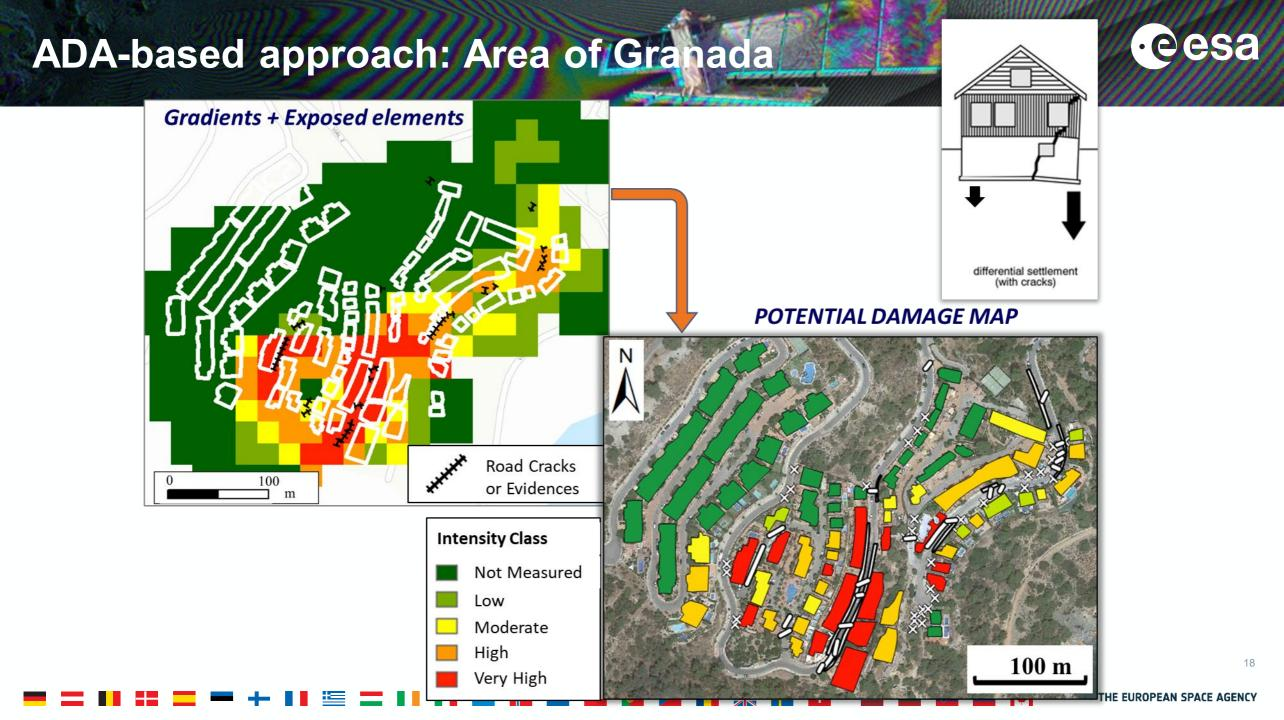



→ THE EUROPEAN SPACE AGENCY

\*











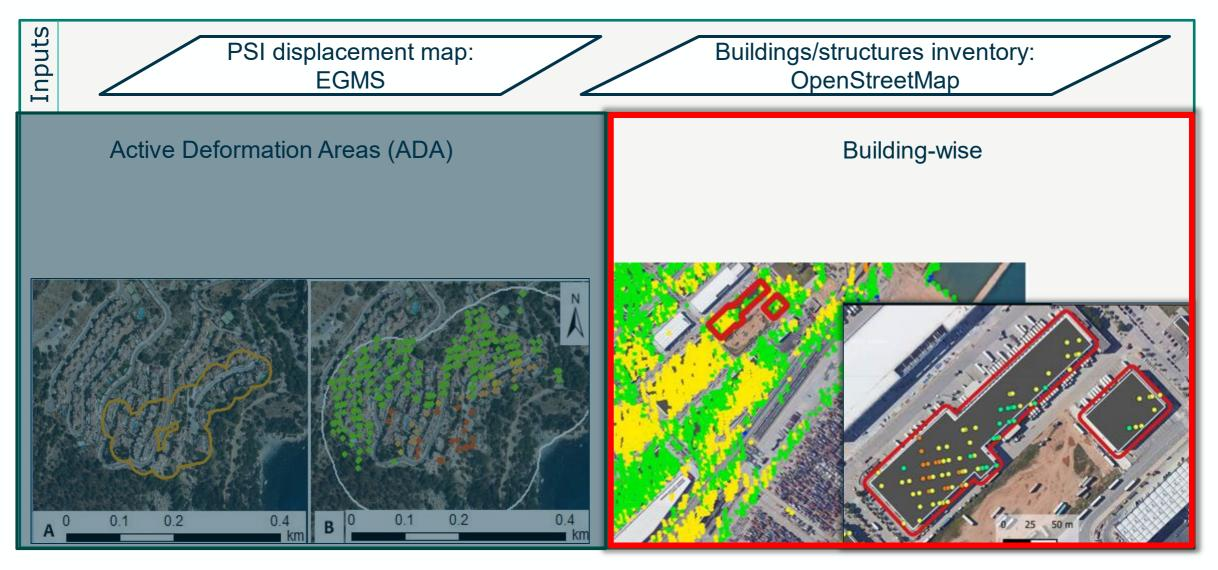


# From Satellite Interferometry displacements to potential damage maps: a tool for risk reduction and urban planning

Anna Barra<sup>a</sup>, Cristina Reyes-Carmona<sup>b</sup>, Gerardo Herrera<sup>b</sup>, Jorge Pedro Galve<sup>c</sup>, Lorenzo Solari<sup>a</sup>, Rosa María Mateos<sup>b</sup>, Jose Miguel Azañón<sup>c</sup>, Marta Béjar-Pizarro<sup>b</sup>, Juan López-Vinielles<sup>b</sup>, José Cuervas<sup>d</sup>, Riccardo Palama<sup>a</sup>, Michele Crosetto<sup>a</sup>, Oriol Monserrat<sup>a</sup>

EUROPEAN SPACE AGENCY

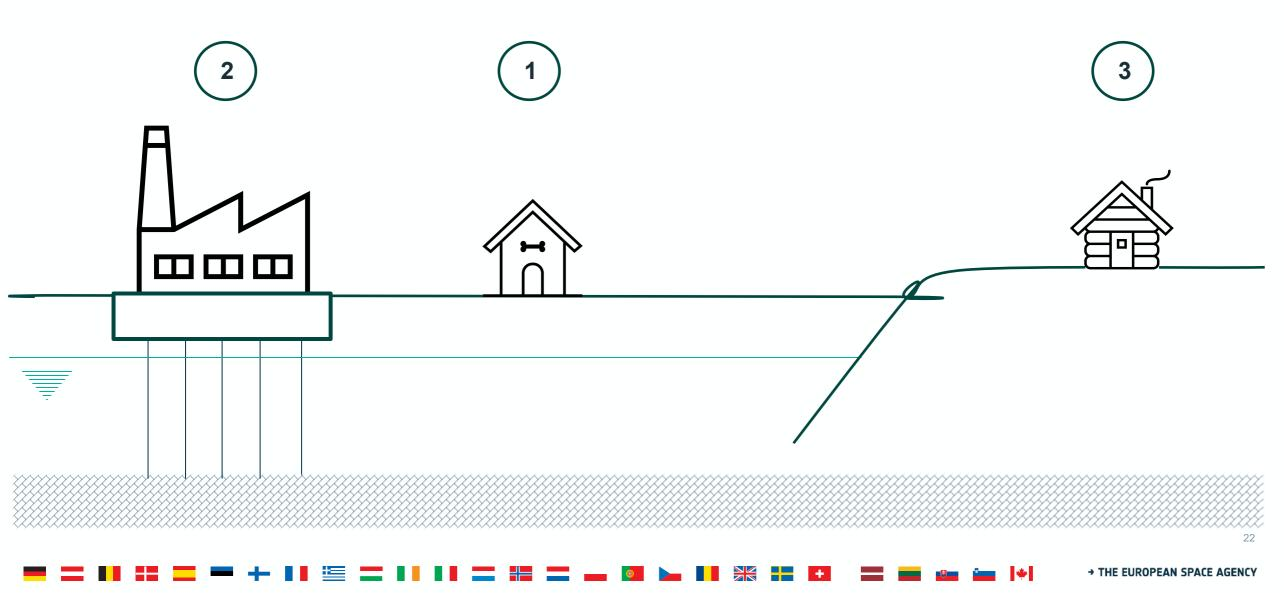




💻 🔜 📲 🚍 💳 🛶 📲 🔚 🔚 🔚 🔚 🔚 🔚 🔚 🔤 🛻 🚳 🍉 📲 🚼 🖬 🖬 📾 🔤 🎃 👘

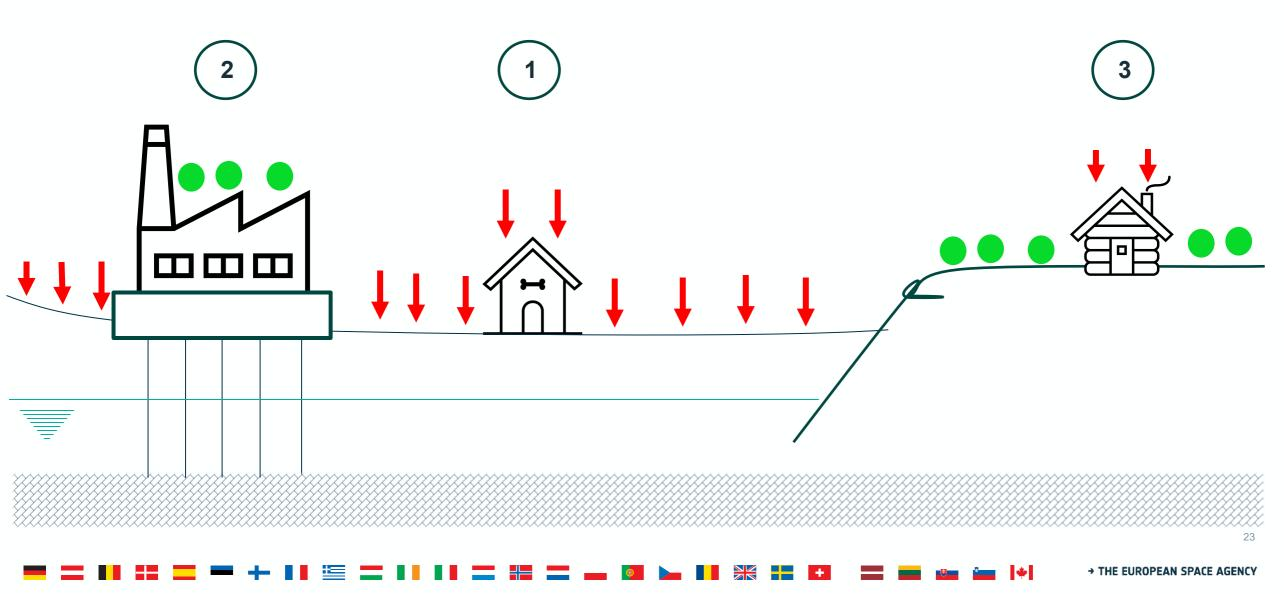
#### Why Building-Wise?





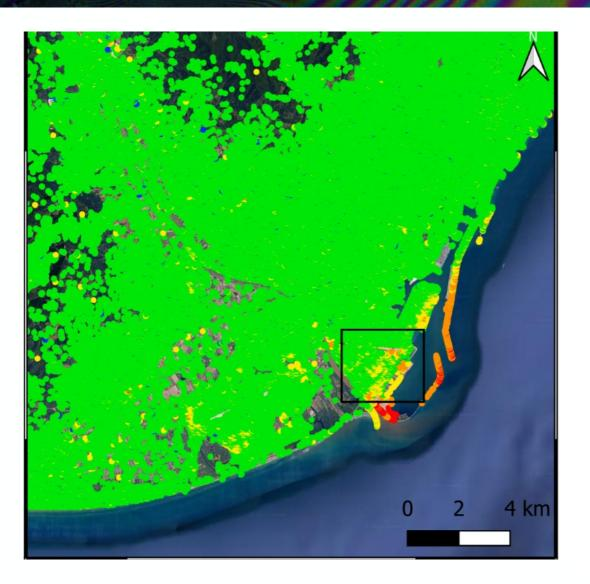
#### Why Building-Wise?

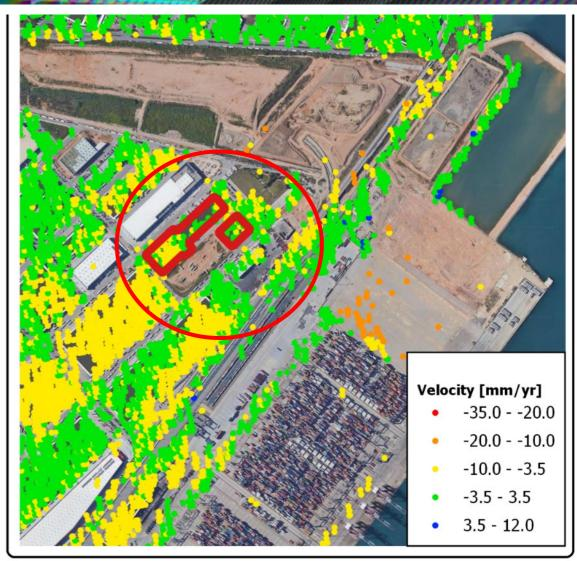




## **Building-wise approach: Barcelona**







#### **Building-wise approach: Barcelona**





238500

Gradient [mm*yr <sup>1</sup> *m <sup>1</sup> ]	
Grad	0.0 - 0.05
	0.05 - 0.15
	0.15 - 0.25
	0.25 - 0.35
	0.35 - 1.0

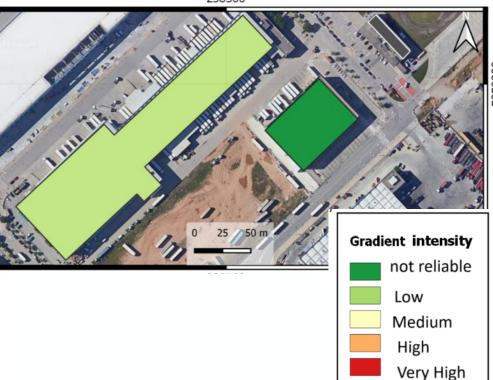
-20.0 - -12.0 -12.0 - -9.0

-9.0 - -5.0 -5.0 - -3.0 -3.0 - 3.0

3.0 - 5.0 5.0 - 12.0 Buffer Building

UULYZUU





→ THE EUROPEAN SPACE AGENCY

#### Remarks



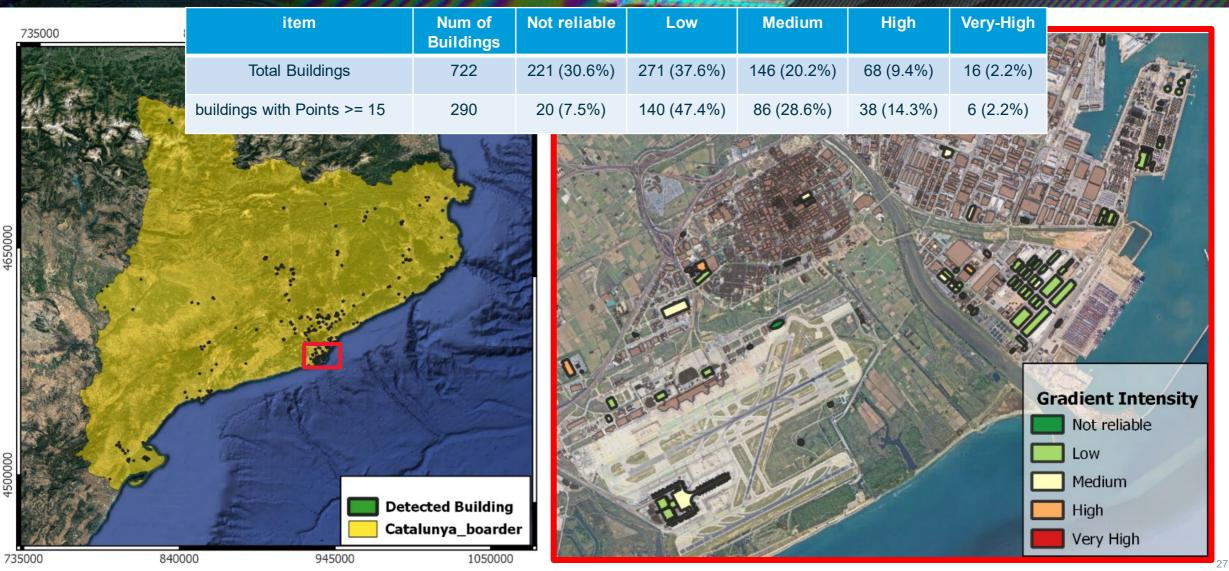
Both methods have been implemented in tools that are optimized to work with the EGMS data, over wide areas: **soon applied to the whole EGMS data** 

Active Deformation Areas (ADA) **Building-wise** Building-scale: more specific and detailed information ADA-scale: less detail ٠ Uncertainty analysis: a minimum number of Applicable everywhere ۲ measurement points is required Small villages, urbanizations, rural areas Industrial buildings, urban areas 0.2 0.4 0.4 0 0.1 В

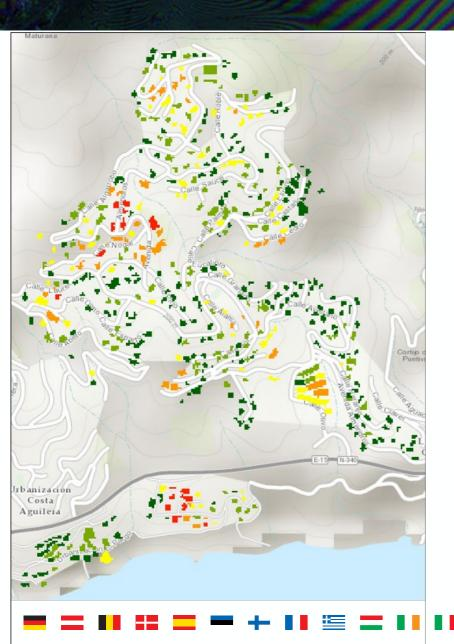
#### **Building-wise approach: Catalunya**



→ THE EUROPEAN SPACE AGENCY



#### Conclusions



- Potential Damage Map: a first step towards a vulnerability assessment
- Product derived exclusively from remote sensing data
  - Tool to support risk analysis, urban planning, and

#### territorial management

• Clear information for different actors, like public

institutions, civil engineers, insurance companies, etc.

THE EUROPEAN SPACE AGENCY



# Thank you for your attention

Contact: anna.barra@cttc.cat





# Thank you for your attention

Contact: anna.barra@cttc.cat

