INTERFEROMETRIC PHASE CORRECTIONS BASED ON ESA'S EXTENDED TIMING ANNOTATION DATASET (ETAD) FOR SENTINEL-1

<u>Victor D. Navarro Sanchez</u>, Christoph Gisinger, Ramon Brcic, Steffen Suchandt, Lukas Krieger, Thomas Fritz Remote Sensing Institute (IMF), German Aerospace Center (DLR) Antonio Valentino Rhea for European Space Agency (ESA) Muriel Pinheiro European Space Agency (ESA)



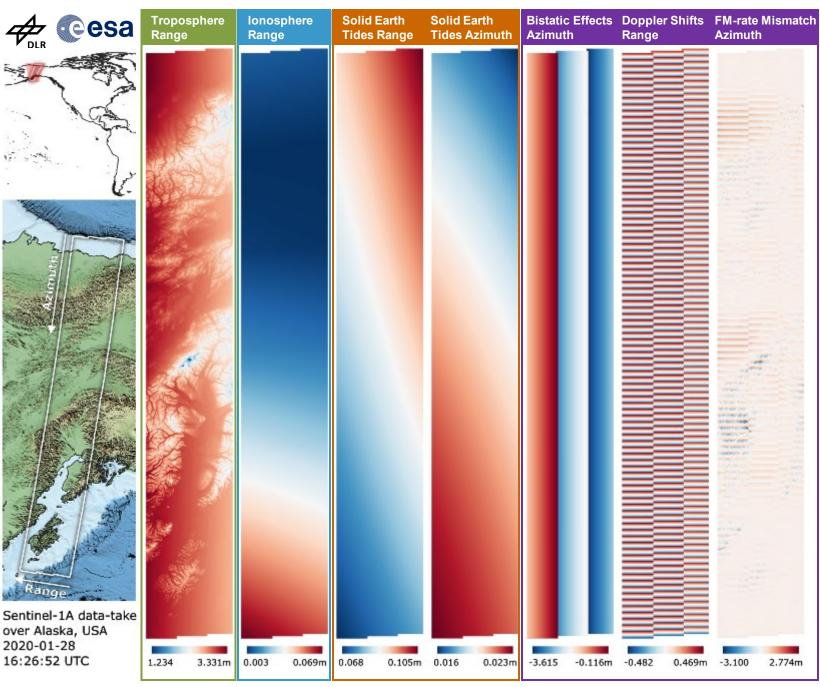
Outline



- 1. Sentinel-1 ETAD
- 2. InSAR corrections based on ETAD
- 3. Tropospheric phase screen corrections
- 4. Interferometric processing results: Alps study case
- 5. Conclusions and outlook

Sentinel-1 ETAD

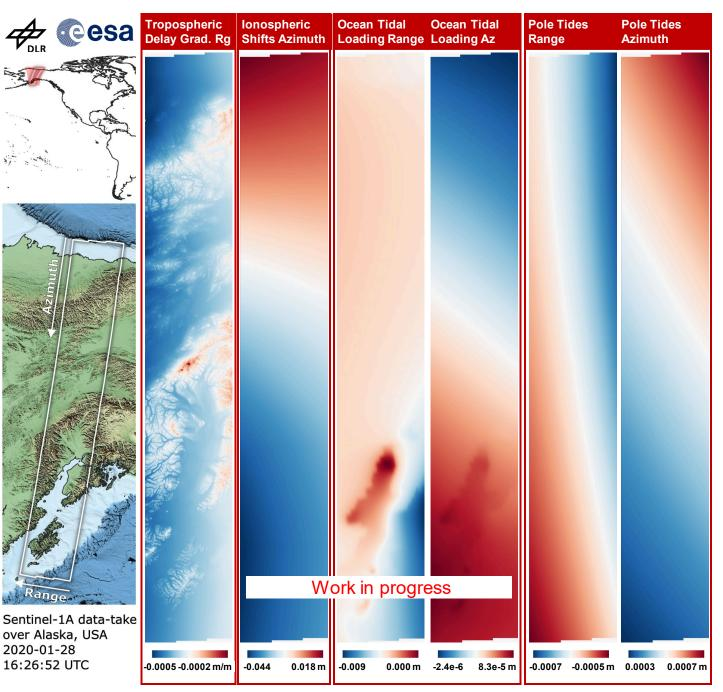
- Extended Timing Annotation
 Dataset for S-1 SAR data
- Gridded corrections (~200m) in SAR slant range and azimuth
 - Tropospheric path delay
 - Ionospheric path delay
 - Solid Earth tides
 - S-1 system corrections
- ETAD routine generation started for IW and SM products
- Public dissemination foreseen Q3/Q4 2023



Poster session: ESA's Extended Timing Annotation Dataset (ETAD) for Sentinel-1 – Product Overview and Progress

Sentinel-1 ETAD Scientific Evolution

- Extended Timing Annotation
 Dataset for S-1 SAR data
- Gridded corrections (~200m) in SAR slant range and azimuth
 - Tropospheric path delay
 - Ionospheric path delay
 - Solid Earth tides
 - S-1 system corrections
- Additional experimental layers
 - Ocean tidal loading
 - Pole tides
 - Ionospheric azimuth shifts
 - Tropospheric delay gradient



Poster session: ESA's Extended Timing Annotation Dataset (ETAD) for Sentinel-1 – Product Overview and Progress

InSAR corrections based on ETAD



- Timing corrections enable enhanced geolocation (single image)
- Differential timing corrections can be converted to interferometric phase corrections (image pair)

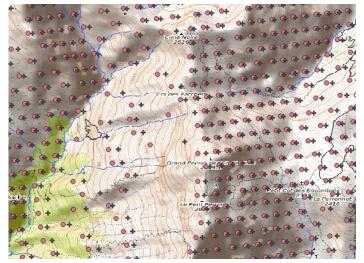
 $\Delta_{\text{delay}} =$

(troposphericCorrectionRg + geodeticCorrectionRg - ionosphericCorrectionRg + TimingCalibrationRg)_{reference}

- (troposphericCorrectionRg + geodeticCorrectionRg - ionosphericCorrectionRg + TimingCalibrationRg)_{secondary}

$$\phi_{\text{ETAD}} = -\Delta_{\text{delay}} 2\pi c/\lambda_{s1}$$

- For InSAR, resampling image pairs to a common grid is required (coregistration)
- ETAD correction grid varies from datatake to datatake:
 - different timing reference (e.g. start/stop times)
 - different resampling of DEM in radar coordinates (range, azimuth)



Basemap data: © OpenStreetMap-contributors, SRTM Basemap style: © OpenTopoMap (CC-BY-SA)

InSAR corrections based on ETAD



- ETAD pilot study¹ → feedback received on ETAD for various applications, including InSAR
- Direct application of ETAD-derived phase corrections to interferometric phase results in visible artefacts (IREA-CNR, TRE ALTAMIRA)
- Tropospheric corrections depend heavily on topography (stratification):

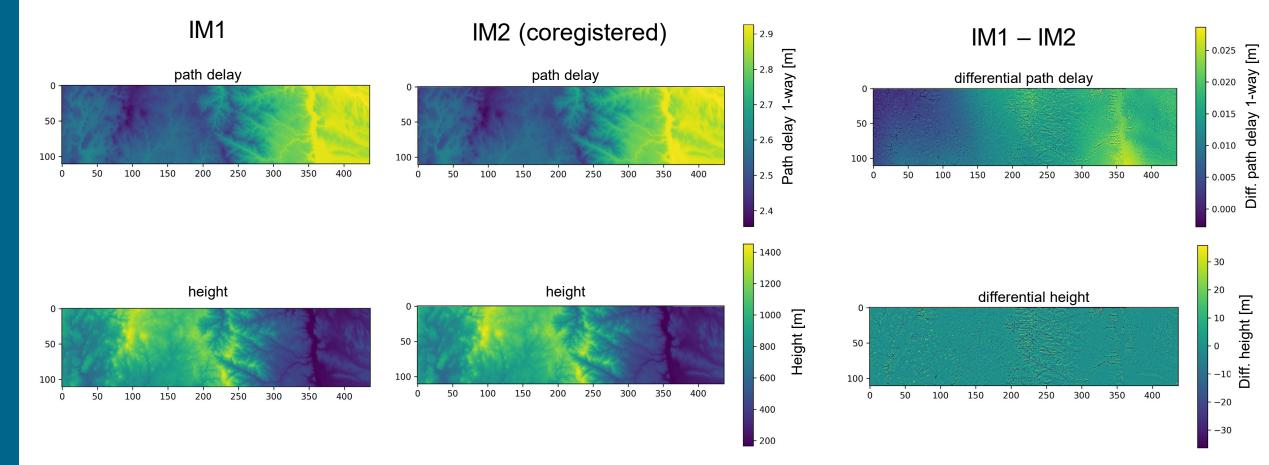
Resampling to different grid must consider local dependency of tropospheric range delay with vertical height (derivative) and the height at the target position

• Adaptation to target height, prior to lateral interpolation: $\Delta \tau_{tropo}(h_{POI}) = \Delta \tau_{tropo}(h_{GP}) + \underbrace{\Delta \tau_{tropo}}_{\Delta h} \cdot (h_{POI} - h_{GP})$ $\downarrow \text{ tropospheric delay at grid point}$ $\downarrow \text{ height at the point of interest}$

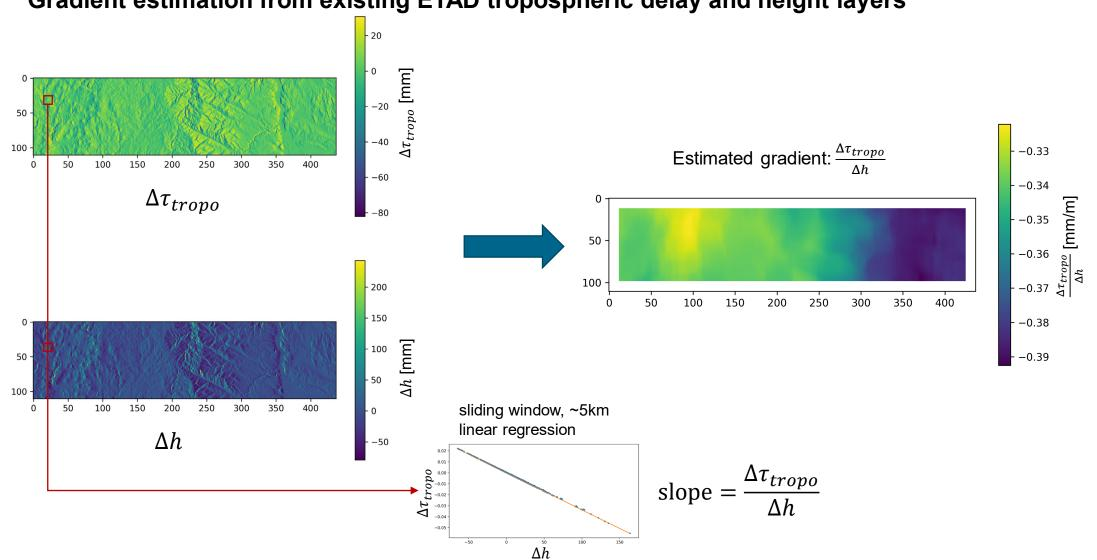
¹ Participating groups in alphabetical order: Caltech, DIAN srl, DLR, ENVEO, IREA-CNR, JPL, Joanneum Research, NORCE, PPO.labs, TRE ALTAMIRA, University of Jena, University of Leeds, University of Strasbourg.



Case study: Western Alps, arbitrary ETAD IW burst, tropospheric path delay



Differential path delay artifacts and extreme values related to height difference

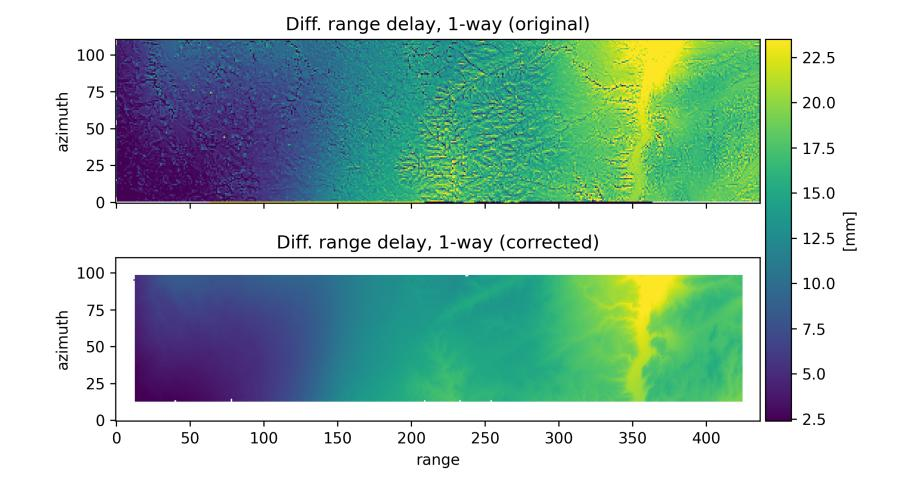


Gradient estimation from existing ETAD tropospheric delay and height layers






Differential range delay, single ETAD burst, $\Delta \tau_{tro_1}$ - $\Delta \tau'_{tro_2}$





ETAD-SE product, new gradient layer (Alaska test case, full S-1 datatake)



DEM Height -20...+6178 m

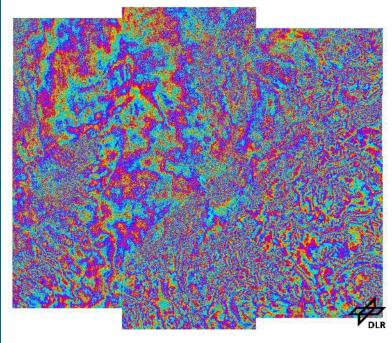
Tropospheric Delay 8.24e-09...2.22e-08 s (1.23...3.33 m)

Tropospheric Gradient -3.33e-12...-1.31e-12 s/m (-0.50...-0.20 mm/m)

Given for every correction grid point. Obtained from support points along the slant range path.

Interferometric processing results: Alps study case

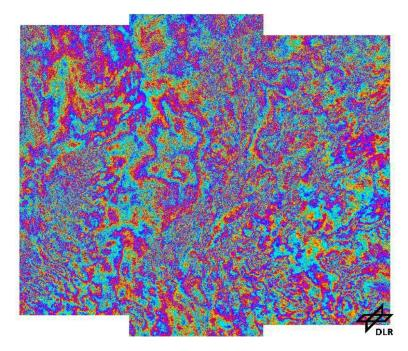
Example: Alps interferogram, summer, short temporal baseline



Diff. interferogram, no corrections

Acquisition date primary Temporal baseline -6 days Eff. baseline -95.9 m 162.2 m Height of amb.

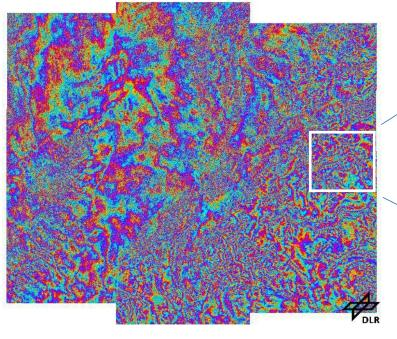
2021-07-23T17:31:37 (SEN-1A) Acquisition date secondary 2021-07-29T17:30:55 (SEN-1B, resliced) Correction screen (tropo+iono+SET)



Corrected interferogram

Interferometric processing results: Alps study case

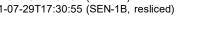
Example: Alps interferogram, summer, short temporal baseline




Diff. interferogram, no corrections


Acquisition date primary Temporal baseline -6 days Eff. baseline -95.9 m 162.2 m Height of amb.

2021-07-23T17:31:37 (SEN-1A) Acquisition date secondary 2021-07-29T17:30:55 (SEN-1B, resliced)







Amplitude



Non-corrected phase



Correction phase screen

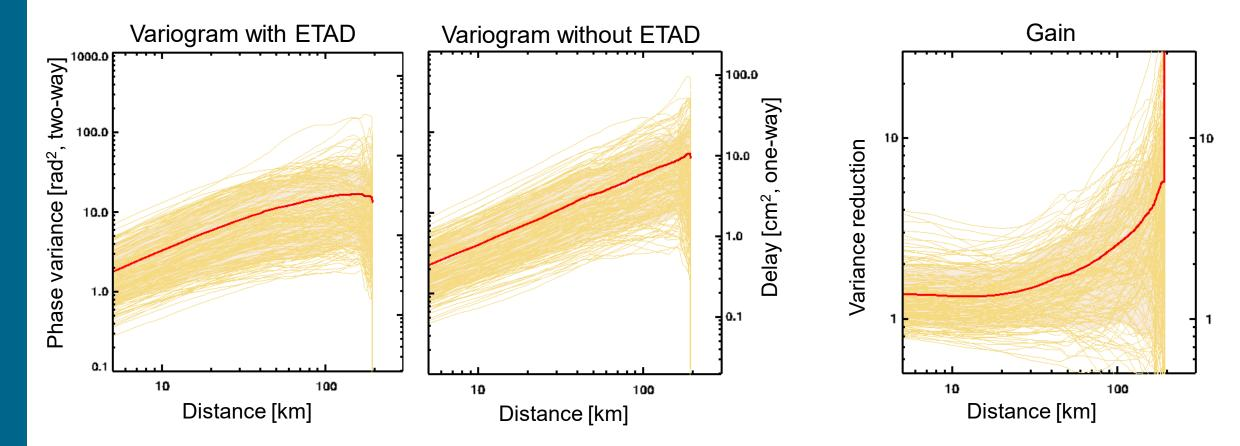


Corrected phase

Interferometric processing results: Alps stack processing

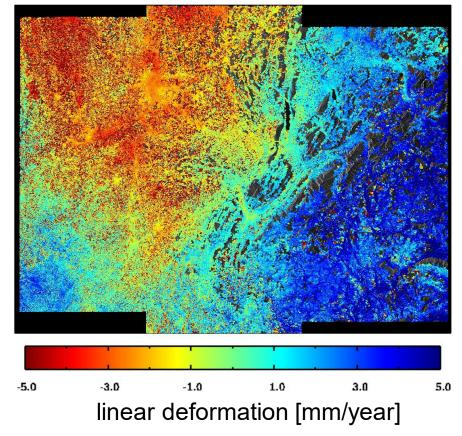
3 years 2019-2021, 176 re-sliced Sen-1A and Sen-1B acquisitions, with and without ETAD corrections

Phase variograms from short temporal baseline interferograms

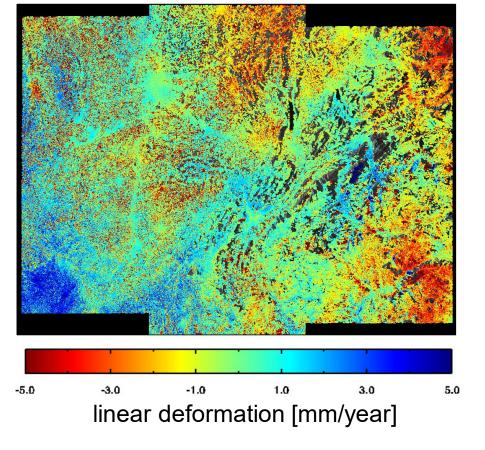


Interferometric processing results: Alps stack processing

Joint PS+DS analysis, linear+seasonal deformation model



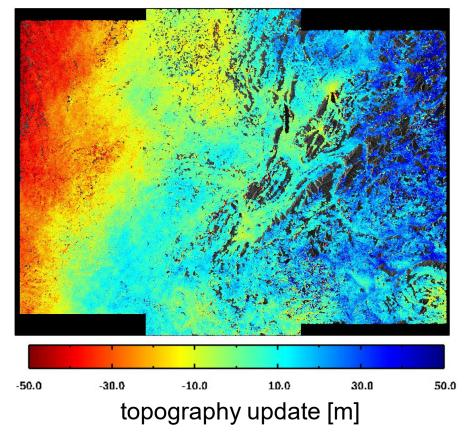
No ETAD corrections



With ETAD corrections

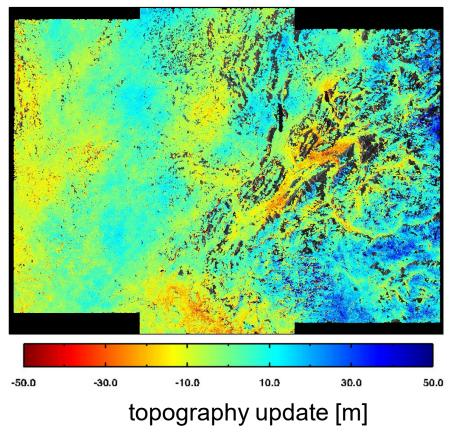
Interferometric processing results: Alps stack processing

Joint PS+DS analysis, linear+seasonal deformation model



No ETAD corrections

With ETAD corrections



Conclusions and outlook



• ETAD base product available from autumn 2023.

Docs and python API: https://sentinel.esa.int/web/sentinel/missions/sentinel-1/data-products/etad-dataset

- ETAD SE currently under development, preliminary results obtained.
- Overall reduction of stratification artifacts, fringes in strong topography areas.
- PS + DS analysis performed on 3 years stack:
 - Variograms show significant reduction of interferometric phase variance as a function of distance between points.
 - Deformation and DEM error spatial trends related to uncorrected medium/large scale effects do not show in the ETAD-corrected stack
- Next: validation and integration of new correction layers (OTL, pole tides)



Funded by the EU Commission's Copernicus Programme through the ESA contract 4000126567/19/I-BG

Programme of the European Union



Disclaimer

"Views and opinion expressed are however those of the author(s) only and the European Commission and/or ESA cannot be held responsible for any use which may be made of the information contained therein"